

## Using Earth Observation Data Cube to Mapping Burned Areas

Mateus de Souza Macul<sup>1</sup>, **Wesley Campanharo<sup>1</sup>**, Fabiano Morelli<sup>2</sup>, Gilberto Ribeiro de Queiroz<sup>1</sup>, Karine Reis Ferreira<sup>1</sup>

<sup>1</sup>Divisão de Observação da Terra e Geoinformática (DIOTG)


<sup>2</sup>Divisão de Projeto Estratégico 4 - DIPE4

Instituto Nacional de Pesquisas Espaciais (INPE)

Caixa Postal: 515, Av. dos Astronautas, 1758 Jardim da Granja - SP - Brasil









Create guidelines: resolution: 30m, 24h




Monitoring is very important to address Climate Changes



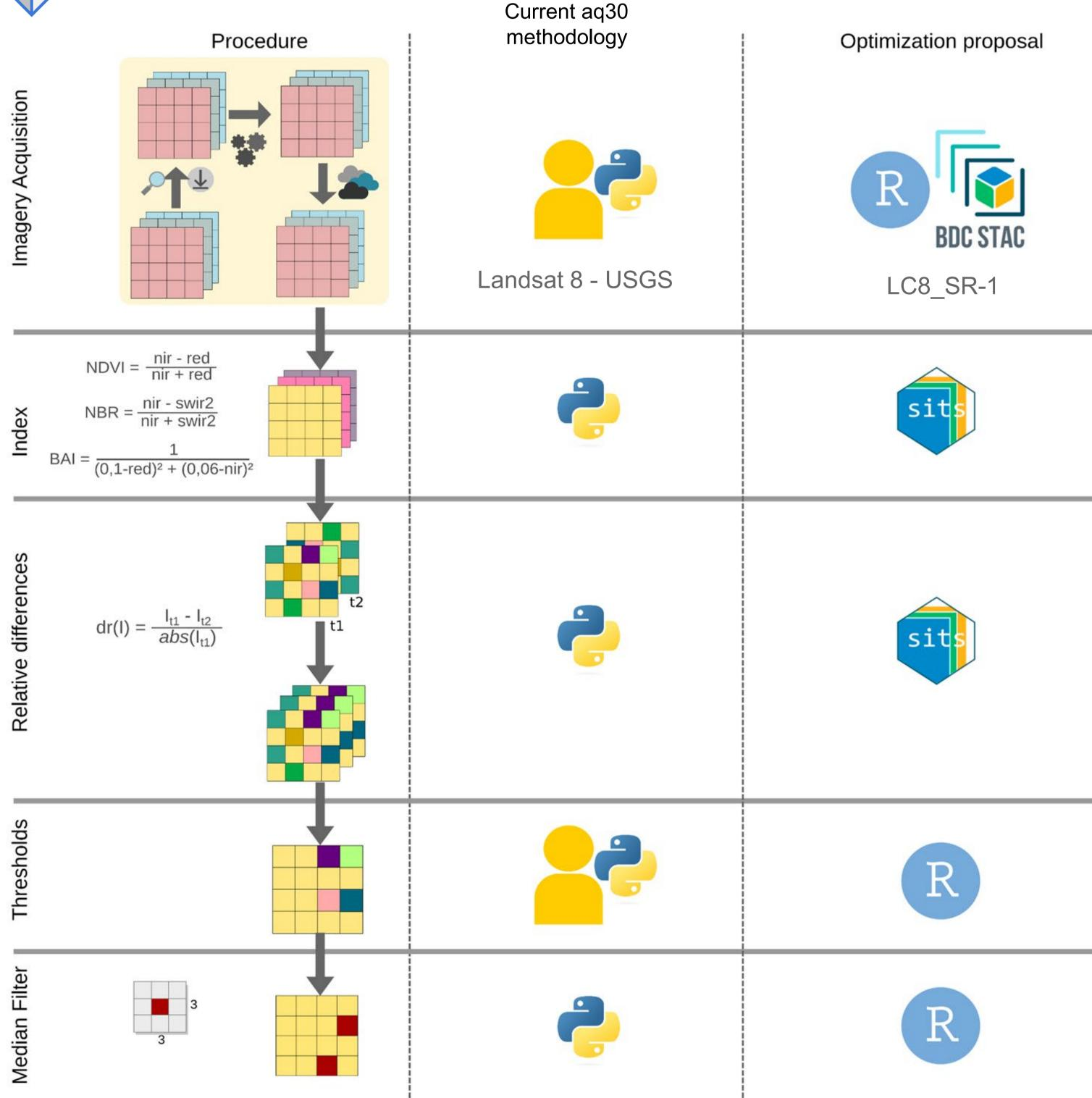
Monitoring fire since 1994.

Aq30m starts 2015

This work aims to evaluate the process of improving the mapping of the burned area used by the INPE's Queimadas Program using Earth Observation (EO) data cubes, developed by the Brazil Data Cube (BDC) project.

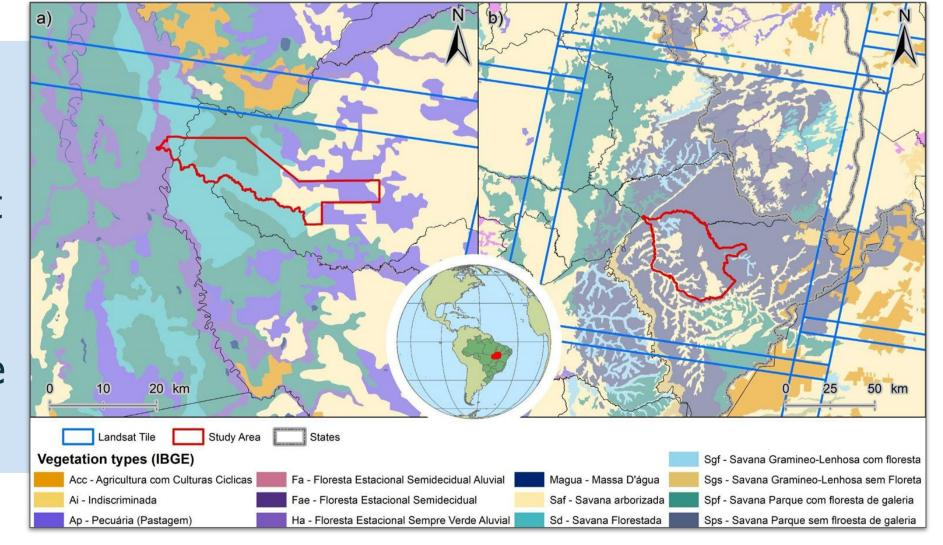


### **Optimization Proposal**



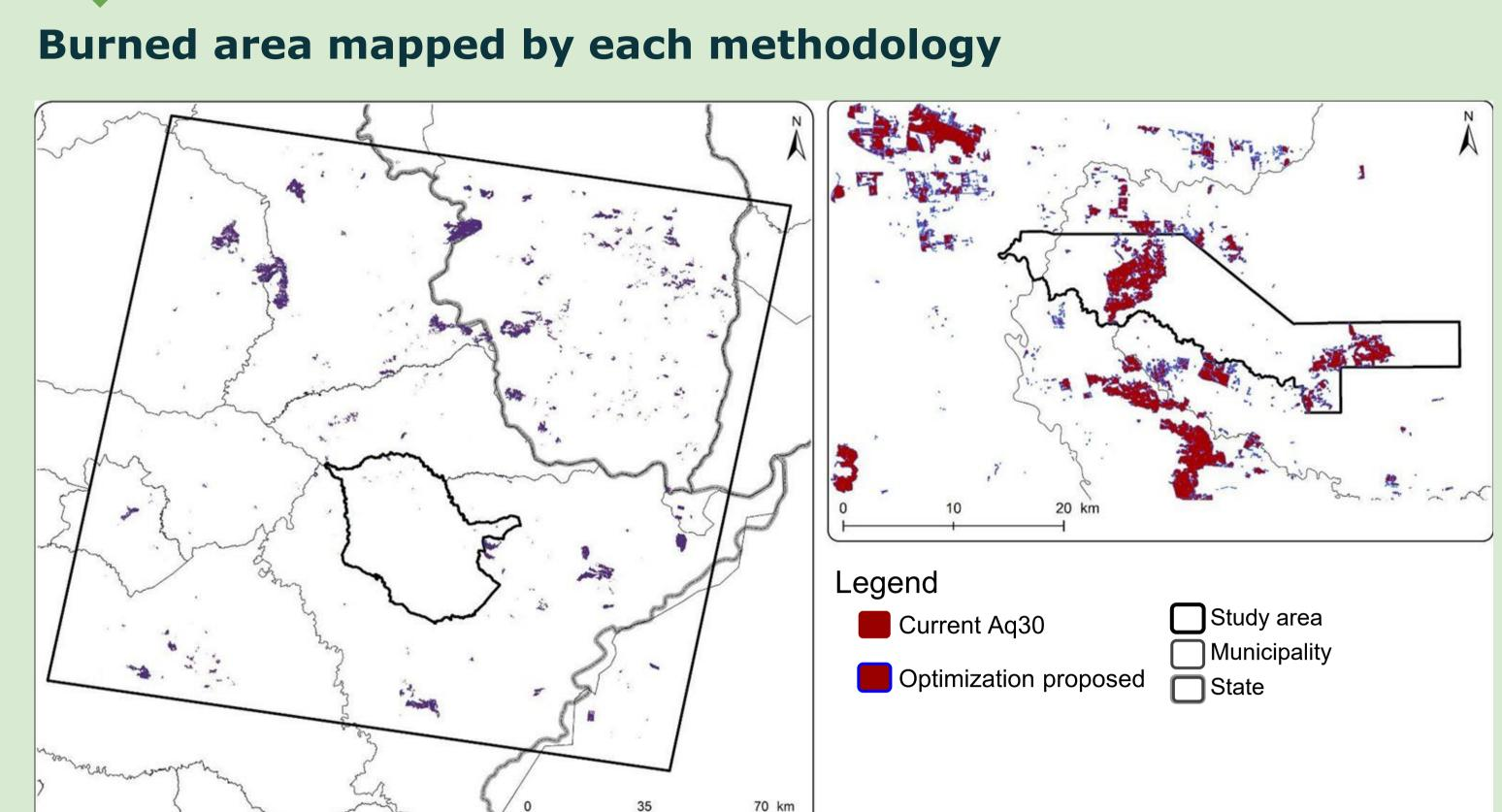
Two areas were chosen in the Cerrado biome.

- Small scale: rural settlement
   São Judas Tadeu;
- Large scale: Landsat Tile covered by the Jalapão State Park.



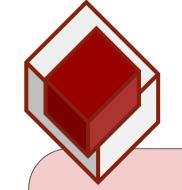


#### Results



Methodology	São Judas Tadeu Settlement (A)		Tile Landsat 227_061 (B)	
	%	km <sup>2</sup>	%	km <sup>2</sup>
Current Aq30m	0,72	1,00	0,68	3,54
Optimization proposed	1,68	2,32	0,74	3,86
Concordance	97,60	134,69	98,59	516,65
Total	100	138,00	100	524,05

# Average time processing the burned area by each step. Current Methodology Imagery Acquisition Index I



#### Final considerations

- Application of EO data cubes and technologies developed by the BDC project to improve burned areas mapping.
- Compatibility evidence of the technologies between the BDC and the INPE's Queimadas Program.
- BDC technology allows access to a large amount of data without the need for downloads and pre-processing.
- Future application: test new improvements, such as the use of Sentinel data.













